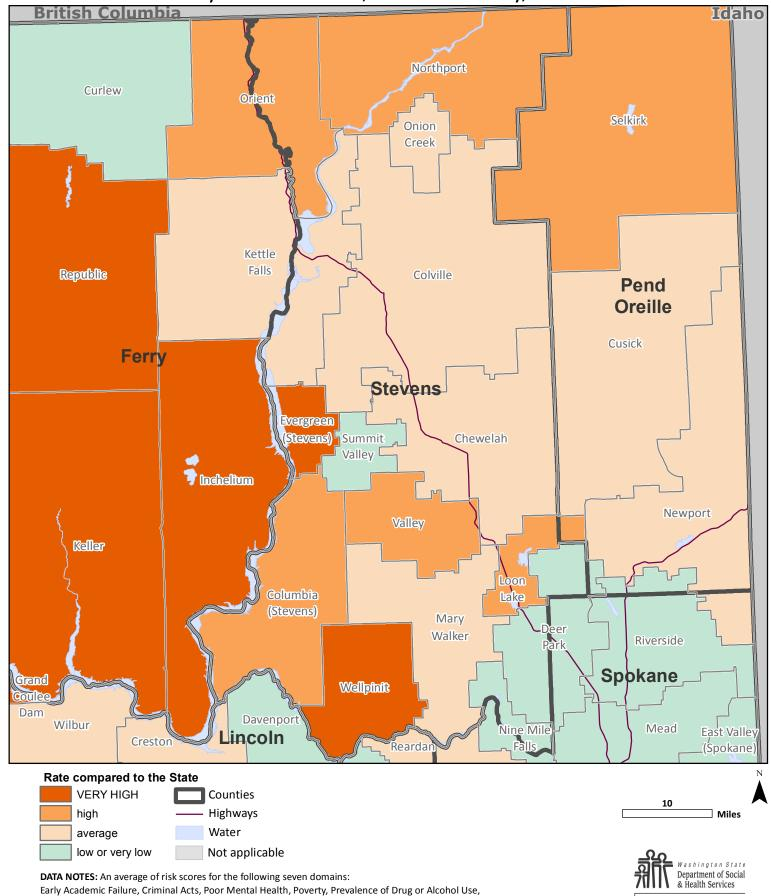
#### **Composite Risk Score**

by School District, Stevens County, 2009



**SOURCES:** DSHS Research and Data Analysis,

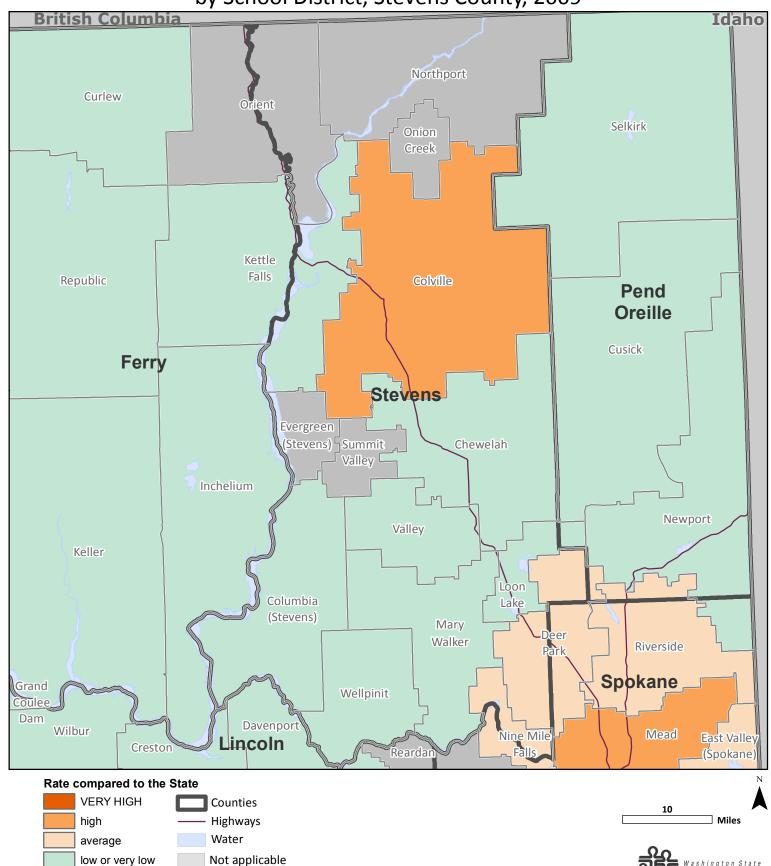
Academic Failure, and Troubled Families. The domain risk scores were calculated using standardized indicators in each domain.

RDA Research & Data

Analysis Division

### Suicide and Suicide Attempts (Age 10-17)

by School District, Stevens County, 2009



**DATA NOTES:** The number of adolescents (age 10-17) who committed suicide or were admitted to the hospital for suicide attempts, per 100,000 adolescents (age 10-17).

Suicides are based on death certificate information. Suicide attempts are based on hospital admissions, but do not include admissions to federal hospitals.

**SOURCES:** Washington State Department of Health,

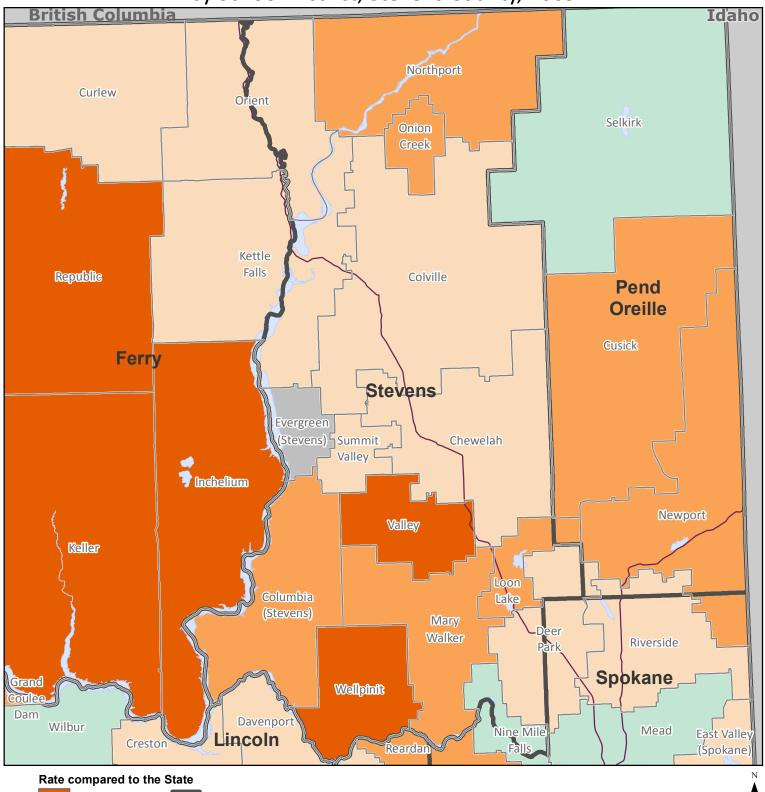
Comprehensive Hospital Abstract Reporting System (CHARS), Death Certificate Data, Population Estimates

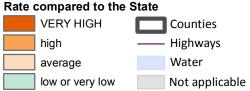
Analysis Division

January 24, 2011

### Poor Academic Performance, Grade 4

by School District, Stevens County, 2009





**DATA NOTES:** The annual number of 4th graders who failed one or more content areas in the Washington Assessment of Student Learning (WASL) as a percentage of all 4th graders

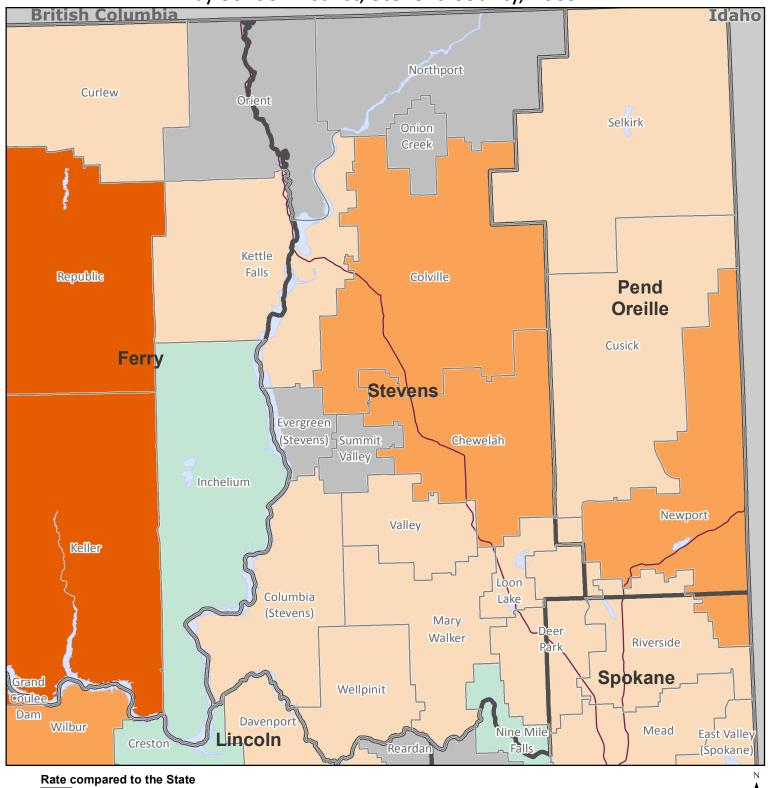
**SOURCES:** Washington State Office of Superintendent of Public Instruction, Instructional Programs, Curriculum and Assessment.




☐ Miles

# Victims of Child Abuse and Neglect in Accepted Referrals

by School District, Stevens County, 2009





**DATA NOTES:** The annual number of children (age birth-17) identified as victims in reports to Child Protective Services that were accepted for further action, per 1,000 children (age birth-17). Children are counted more than once if they are reported as a victim more than once during the year. A 'referral' is a report of suspected child abuse.

**SOURCES:** DSHS Children's Administration, Administrative Services, FamLink Data Warehouse. Population Estimates: Washington State Department of Health

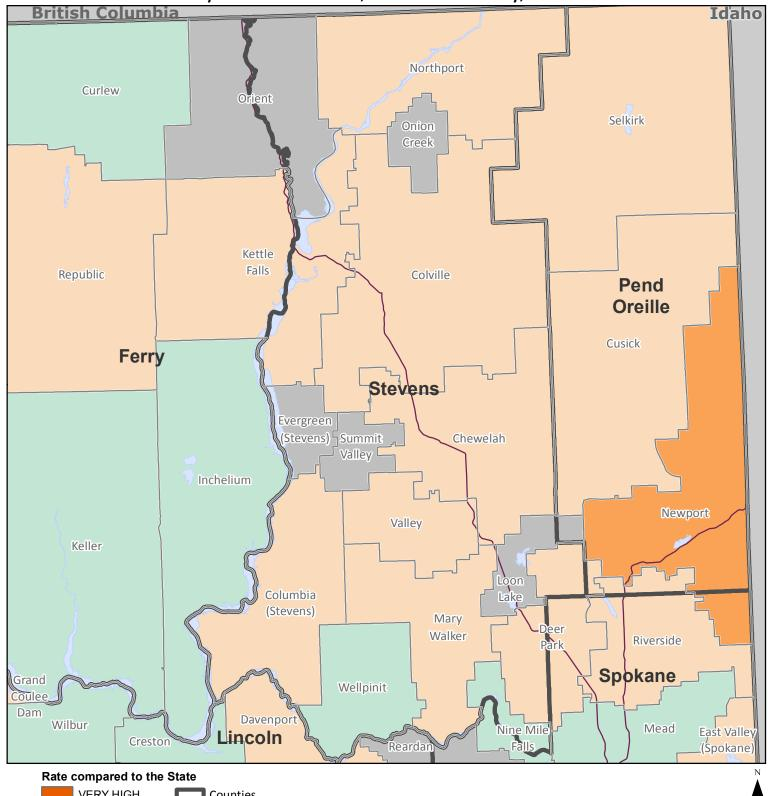


Miles

RDA Research & Data Analysis Division

# Temporary Assistance to Needy Families (TANF), Child Recipients

by School District, Stevens County, 2009





**DATA NOTES:** The yearly number of children (age birth-17) participating in Aid to Families (AFDC/TANF) programs in the fiscal year, per 1,000 children (age birth-17).

**SOURCES:** DSHS Research and Data Analysis, Automated Client Eligibility System and Warrant Roll. Population Estimates: Washington State Department of Health

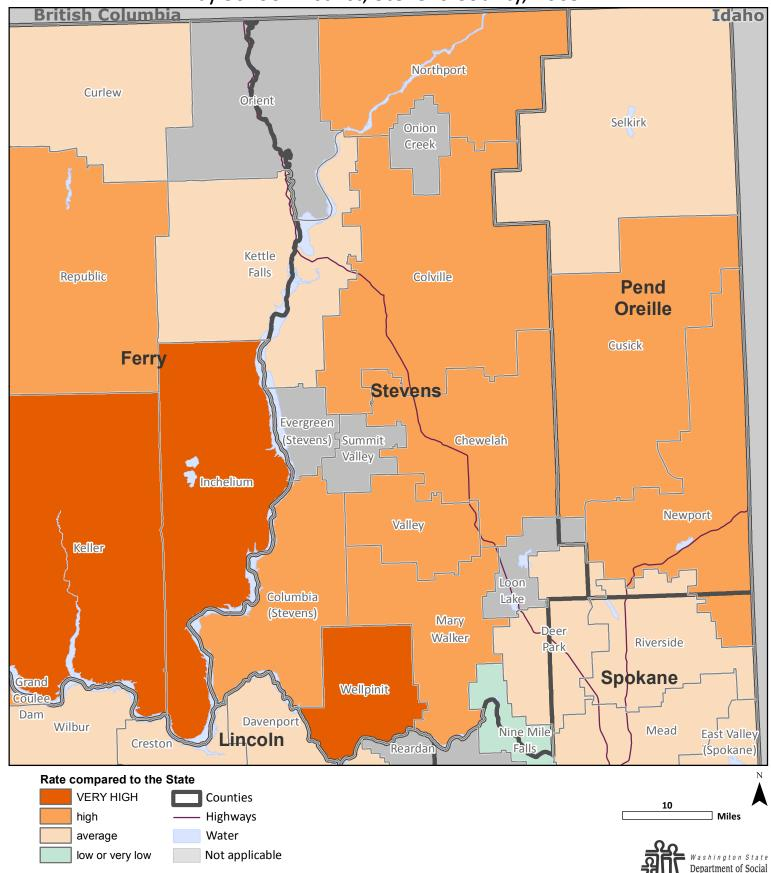


Miles

RDA Research & Data Analysis Division

## **Food Stamp Recipients (All Ages)**

by School District, Stevens County, 2009



**DATA NOTES:** The number of persons (all ages) receiving food stamps in the fiscal year, per 1,000 persons (all ages).

**SOURCES:** DSHS Research and Data Analysis, Automated Client Eligibility System and Warrant Roll. Population Estimates: Washington State Department of Health

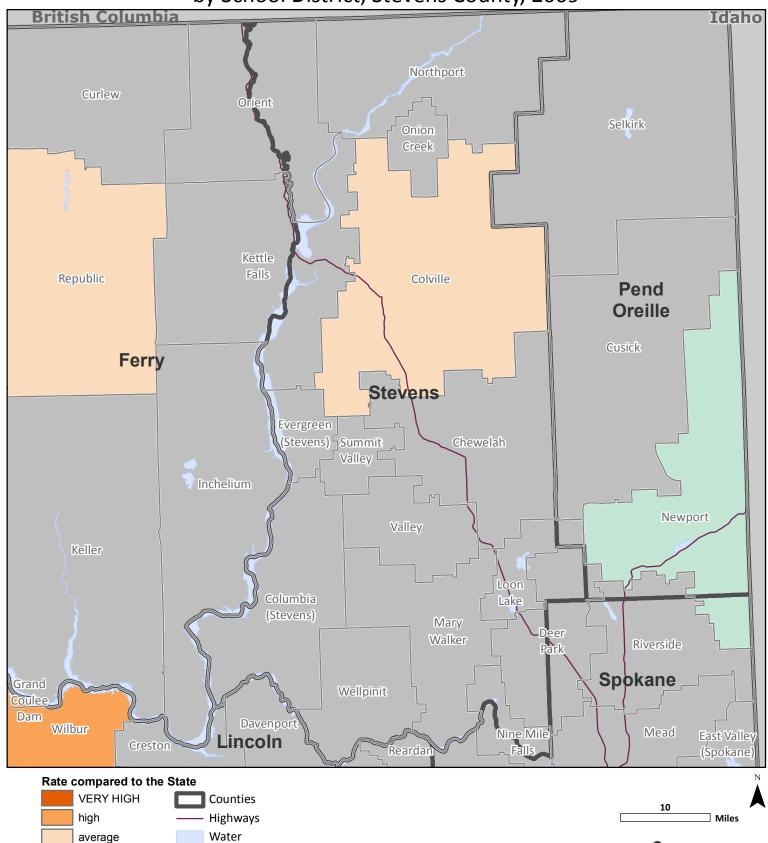
RDA Research & Data

Analysis Division

& Health Services

### **Total Arrests (Age 10-17)**

by School District, Stevens County, 2009



**DATA NOTES:** The number of arrests of adolescents (age 10-17) for any crime, per 1,000 adolescents (age 10-17).

low or very low

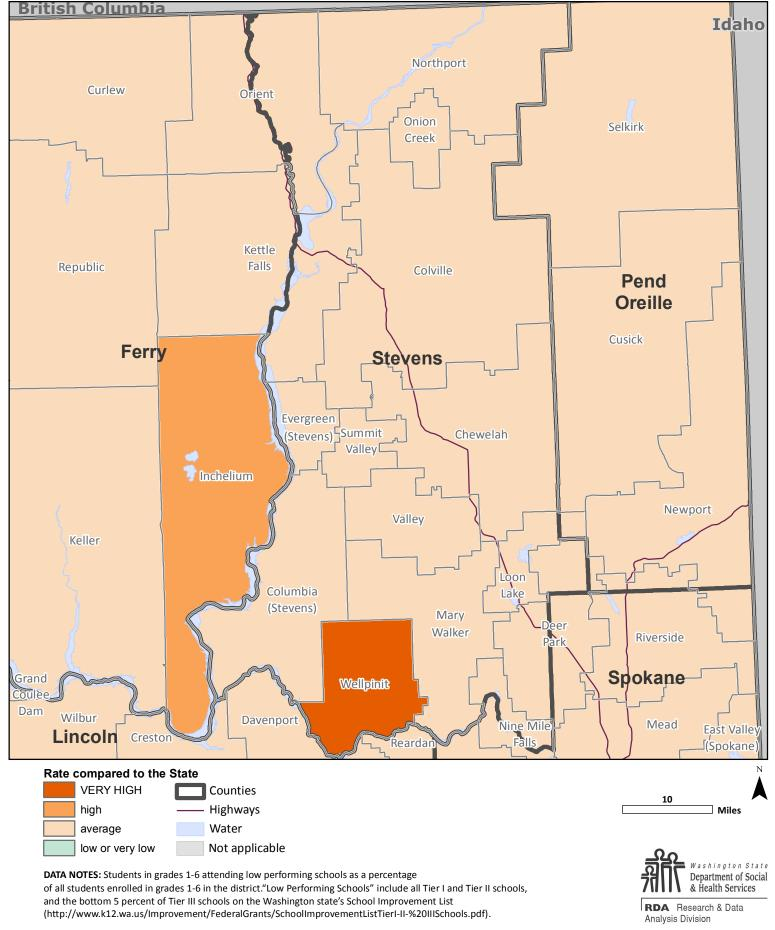
**SOURCES:** Washington Association of Sheriffs and Police Chiefs, Uniform Crime Report (UCR), Tables 40 and 50. Population Estimates: Washington State Department of Health

Not applicable

RDA Research & Data Analysis Division

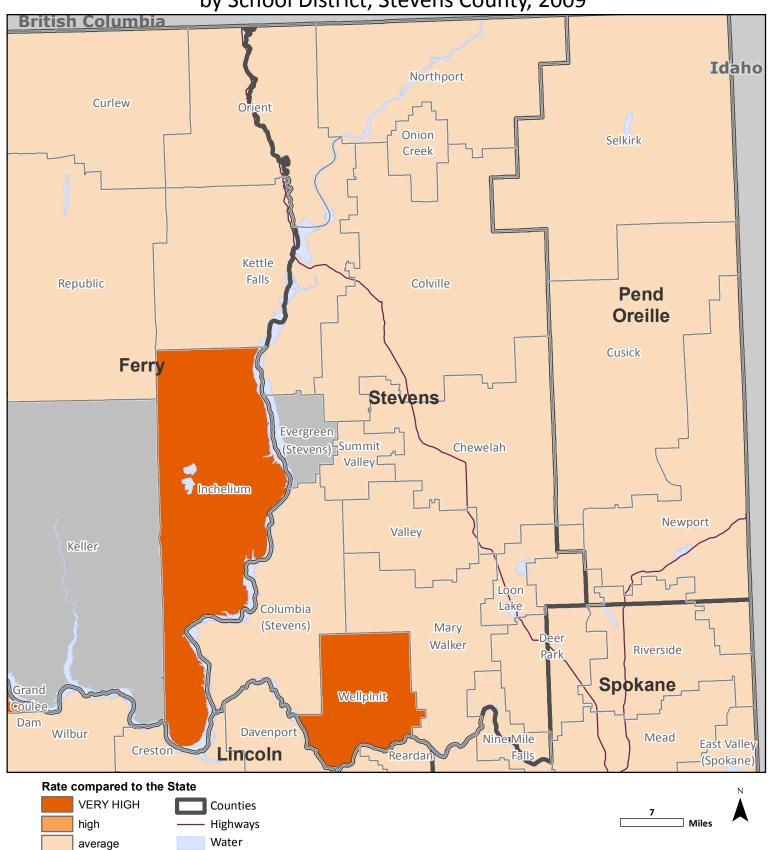
### Students in Low Performing Schools, Grades 1-6

by School District, Stevens County, 2009



## **Students in Low Performing Schools, Grades 7-9**

by School District, Stevens County, 2009



**DATA NOTES:** Students in grades 7-9 attending low performing schools as a percentage of all students enrolled in grades 7-9 in the district."Low Performing Schools" include all Tier I and Tier II schools, and the bottom 5 percent of Tier III schools on the Washington state's School Improvement List (http://www.k12.wa.us/Improvement/FederalGrants/SchoolImprovementListTierI-II-%20IIISchools.pdf).

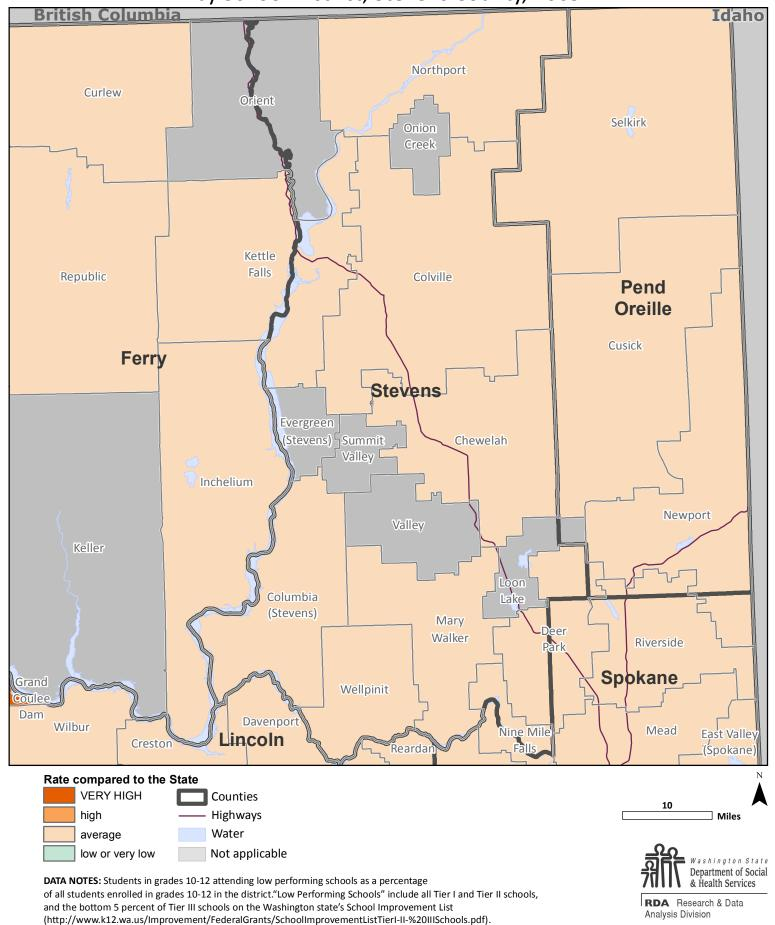
Not applicable

low or very low

Department of Social

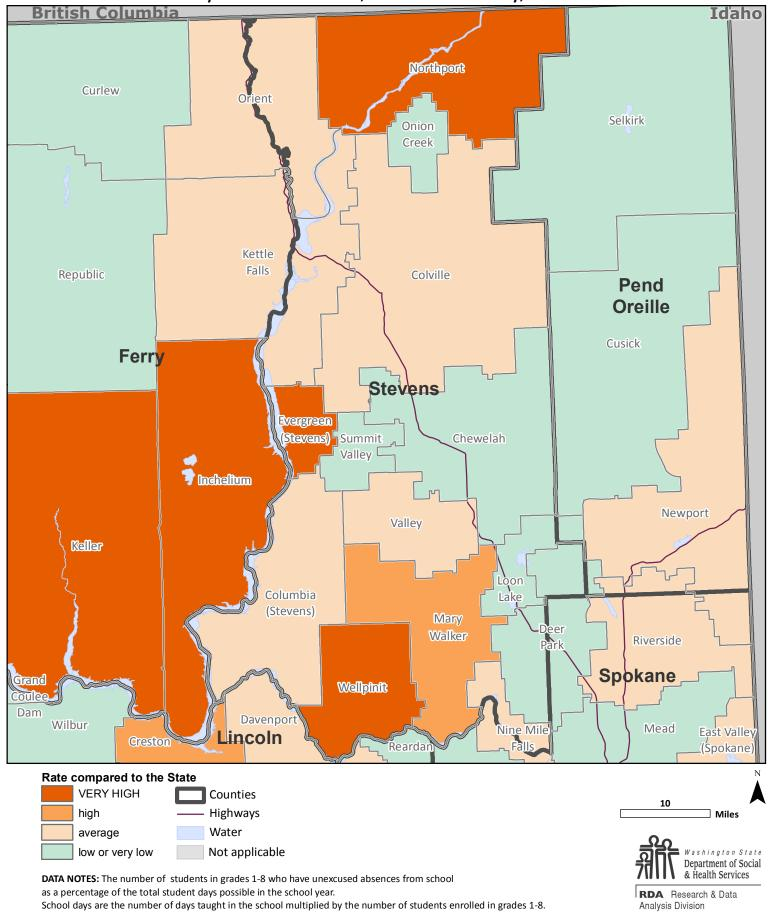
# **Students in Low Performing Schools, Grades 10-12**

by School District, Stevens County, 2009



#### Absenteeism, Grades 1-8

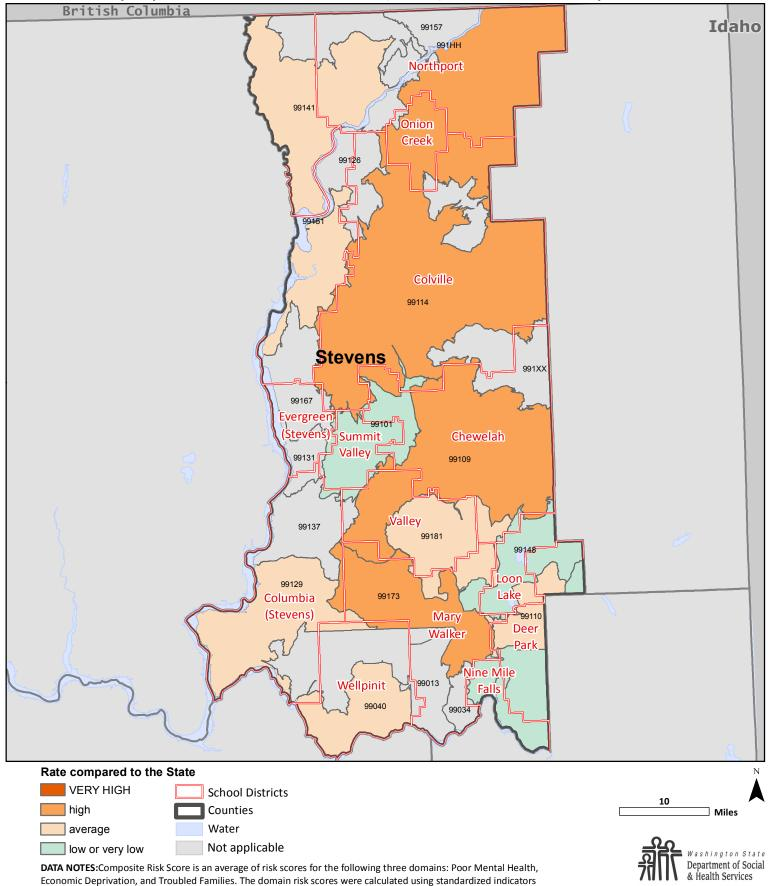
by School District, Stevens County, 2009



January 25, 2011

#### **Composite Risk Score**

by Zip Code Tabulation Area (ZCTA), Stevens County, 2009



**SOURCES:** DSHS Research and Data Analysis, Community Outcome and Risk Evaluation Geographic Information System (CORE-GIS). County, School District, and ZCTA boundaries from US Census Bureau 2009 TIGER files.

summary data from Census 2000.

in each domain. Composite Risk Score for each ZCTA is mapped based on the standard deviations from the mean score.

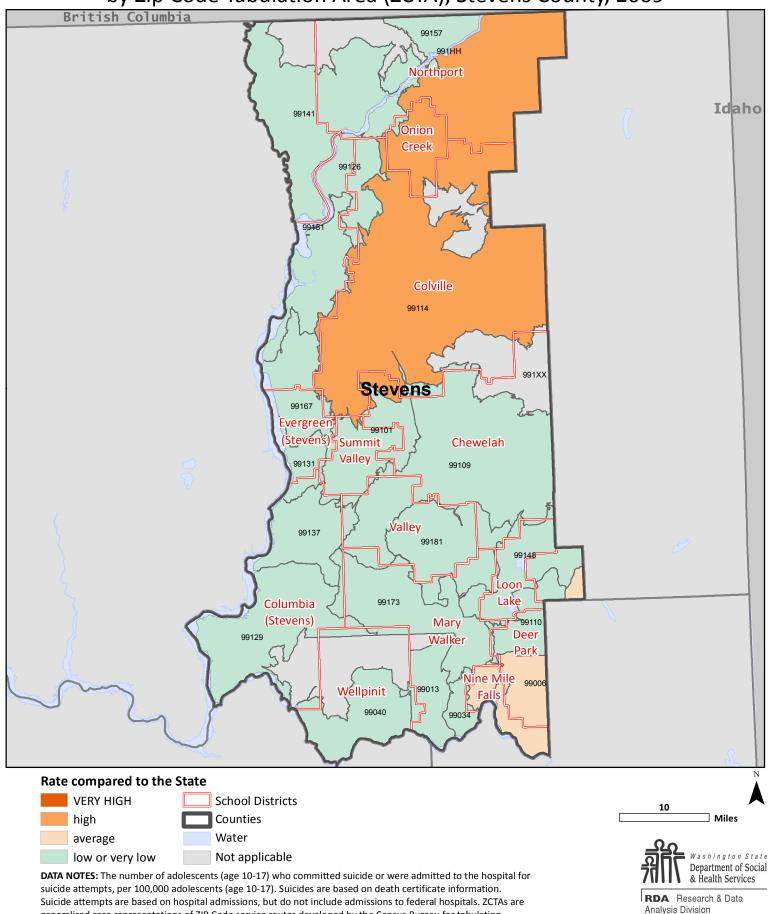
ZCTAs are generalized area representations of ZIP Code service routes developed by the Census Bureau for tabulating

RDA Research & Data

Analysis Division

### Suicide and Suicide Attempts (Age 10-17)

by Zip Code Tabulation Area (ZCTA), Stevens County, 2009



January 26, 2011

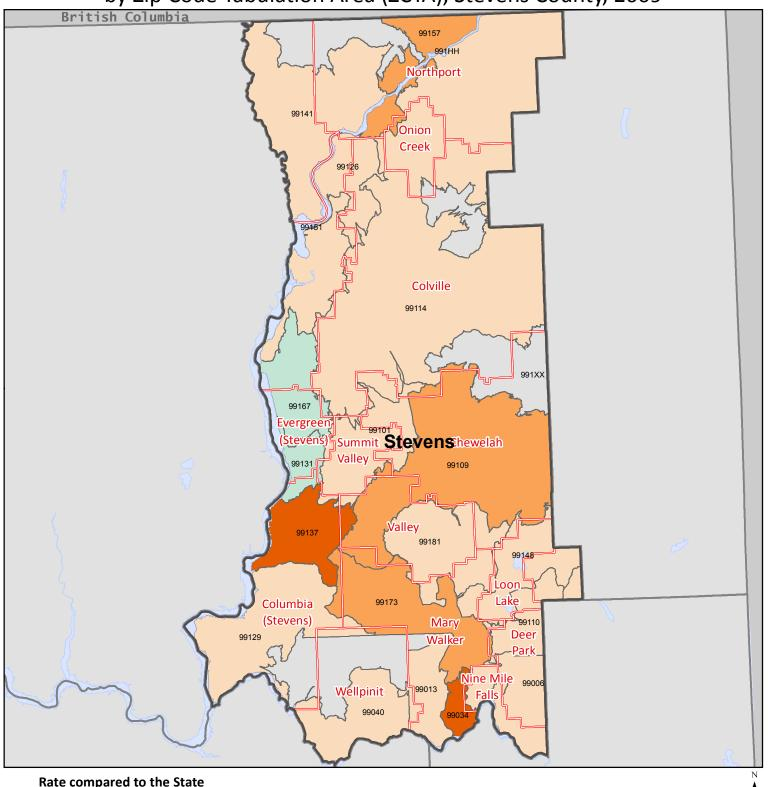
**SOURCES:** DSHS Research and Data Analysis, Community Outcome and Risk Evaluation Geographic Information System (CORE-GIS). County, School District, and ZCTA boundaries from US Census Bureau 2009 TIGER files.

generalized area representations of ZIP Code service routes developed by the Census Bureau for tabulating

summary data from Census 2000.

### Victims of Child Abuse and Neglect in Accepted Referrals

by Zip Code Tabulation Area (ZCTA), Stevens County, 2009





**DATA NOTES:** The annual number of children (age birth-17) identified as victims in reports to Child Protective Services that were accepted for further action, per 1,000 children (age birth-17). Children are counted more than once if they are reported as a victim more than once during the year. A 'referral' is a report of suspected child abuse. ZCTAs are generalized area representations of ZIP Code service routes developed by the Census Bureau for tabulating summary data from Census 2000.

**SOURCES:** DSHS Research and Data Analysis, Community Outcome and Risk Evaluation Geographic Information System (CORE-GIS). County, School District, and ZCTA boundaries from US Census Bureau 2009 TIGER files.

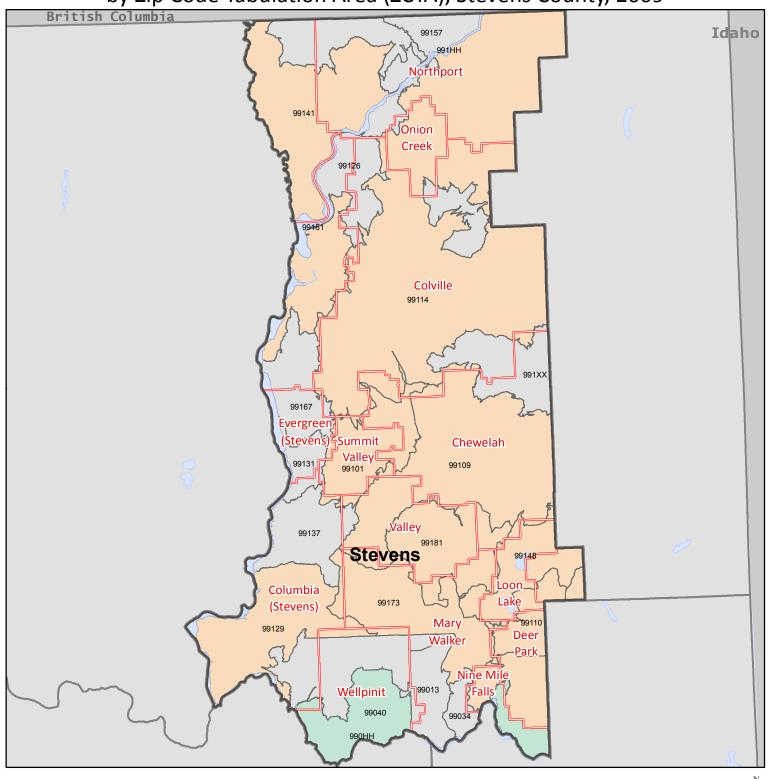


Analysis Division

January 26, 2011

# Temporary Assistance to Needy Families (TANF), Child Recipients

by Zip Code Tabulation Area (ZCTA), Stevens County, 2009





average Water
low or very low Not applicable

**DATA NOTES:** The yearly number of children (age birth-17) participating in Aid to Families (AFDC/TANF) programs in the fiscal year, per 1,000 children (age birth-17). ZCTAs are generalized area representations of ZIP Code service routes developed by the Census Bureau for tabulating summary data from Census 2000.

**SOURCES:** DSHS Research and Data Analysis, Community Outcome and Risk Evaluation Geographic Information System (CORE-GIS). County, School District, and ZCTA boundaries from US Census Bureau 2009 TIGER files.

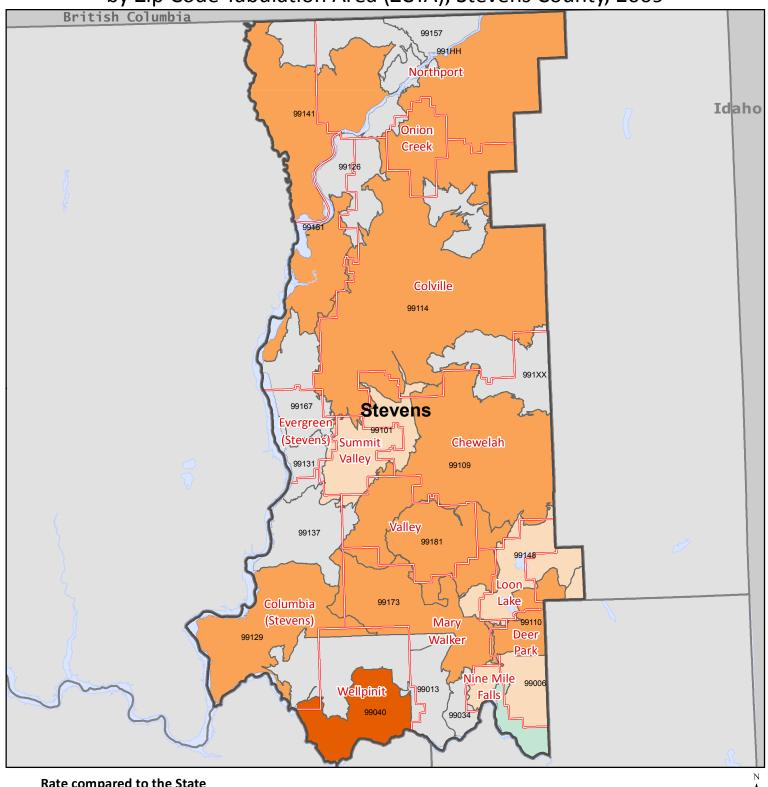


RDA Research & Data
Analysis Division

January 26, 2011

### **Food Stamp Recipients (All Ages)**

by Zip Code Tabulation Area (ZCTA), Stevens County, 2009





**DATA NOTES:** The number of persons (all ages) receiving food stamps in the fiscal year, per 1,000 persons (all ages). ZCTAs are generalized area representations of ZIP Code service routes developed by the Census Bureau for tabulating summary data from Census 2000.

**SOURCES:** DSHS Research and Data Analysis, Community Outcome and Risk Evaluation Geographic Information System (CORE-GIS). County, School District, and ZCTA boundaries from US Census Bureau 2009 TIGER files.



RDA Research & Data Analysis Division

January 26, 2011